University of New Orleans

ScholarWorks@UNO

DRU Workshop 2011 Presentations - Disaster Resistant University Workshop: Building Partnerships in Mitigation

Conferences and Workshops

2-2011

Getting on the Map: Using GIS to Assess Risk and Create Resilience Throughout Campus

Andre Le Duc University of Oregon

Follow this and additional works at: https://scholarworks.uno.edu/dru2011

Recommended Citation

Le Duc, Andre, "Getting on the Map: Using GIS to Assess Risk and Create Resilience Throughout Campus" (2011). DRU Workshop 2011 Presentations - Disaster Resistant University Workshop: Building Partnerships in Mitigation. Paper 16.

https://scholarworks.uno.edu/dru2011/16

This Presentation is brought to you for free and open access by the Conferences and Workshops at ScholarWorks@UNO. It has been accepted for inclusion in DRU Workshop 2011 Presentations - Disaster Resistant University Workshop: Building Partnerships in Mitigation by an authorized administrator of ScholarWorks@UNO. For more information, please contact scholarworks@uno.edu.



Getting on the Map!

Using GIS to Assess Risk and Create Resilience Throughout Campus

Disaster Resistant University Workshop

University of New Orleans

February 16th 2011

February 16th 2011

André Le Duc

Director
UO Emergency Management

University of Oregon

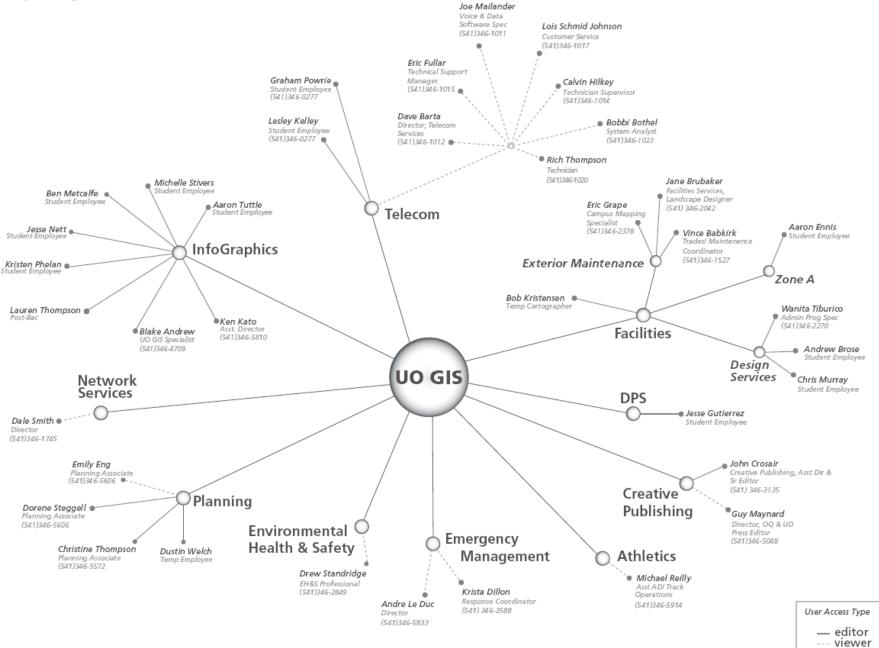
Vice-Chair

IAEM-University College Caucus

List Manager

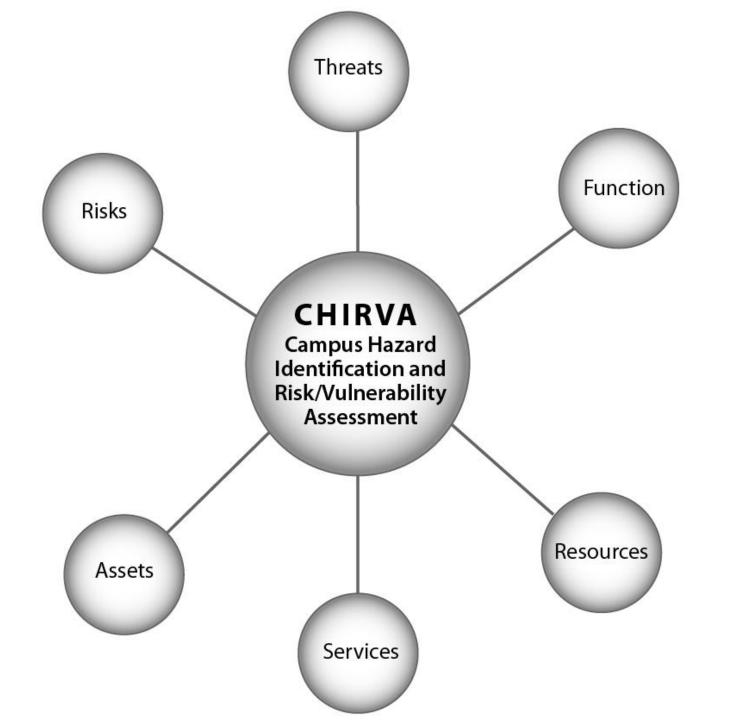
Disaster Resilient University (DRU) Listserv



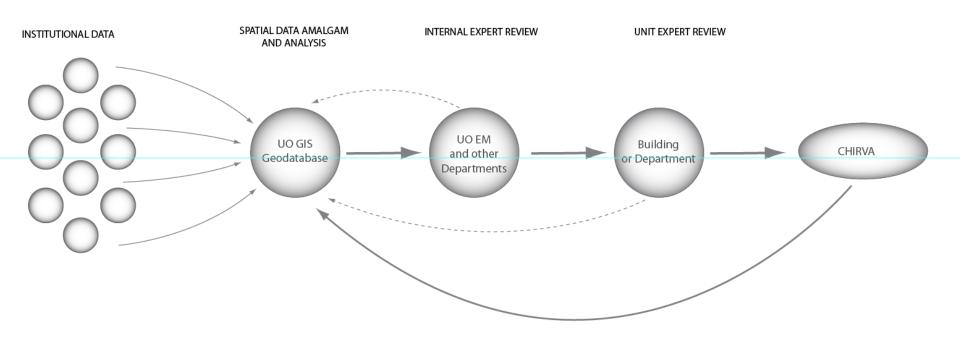


CHIRVA

Campus Hazard Identification and Risk/Vulnerability Assessment



PROCESS MODEL



MULTI-SCALE



FLOOR - LEVEL

BUILDING - LEVEL

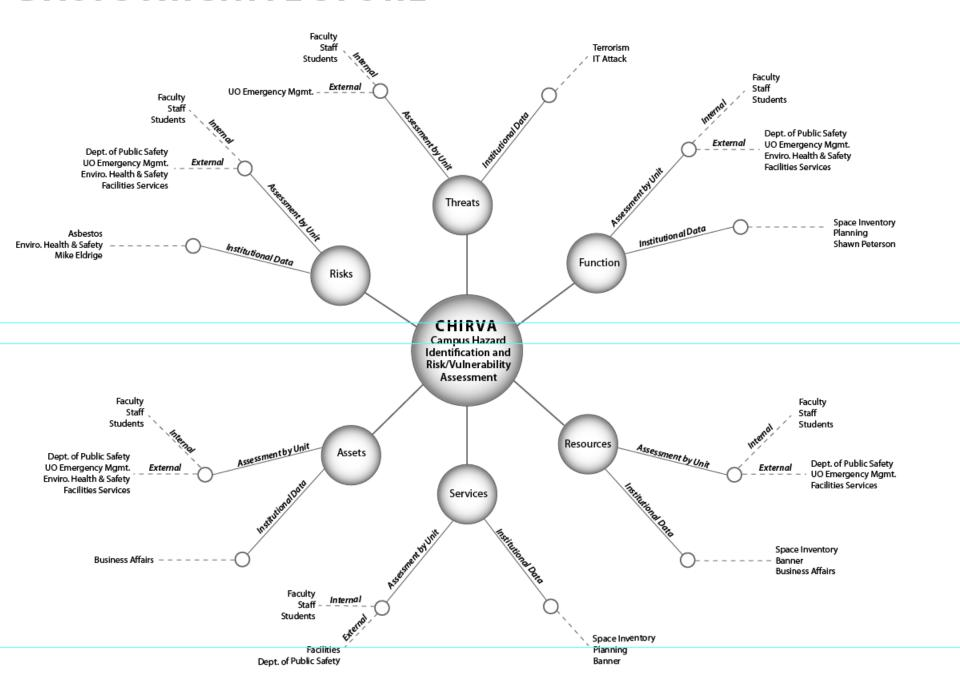
DEPARTMENT - LEVEL

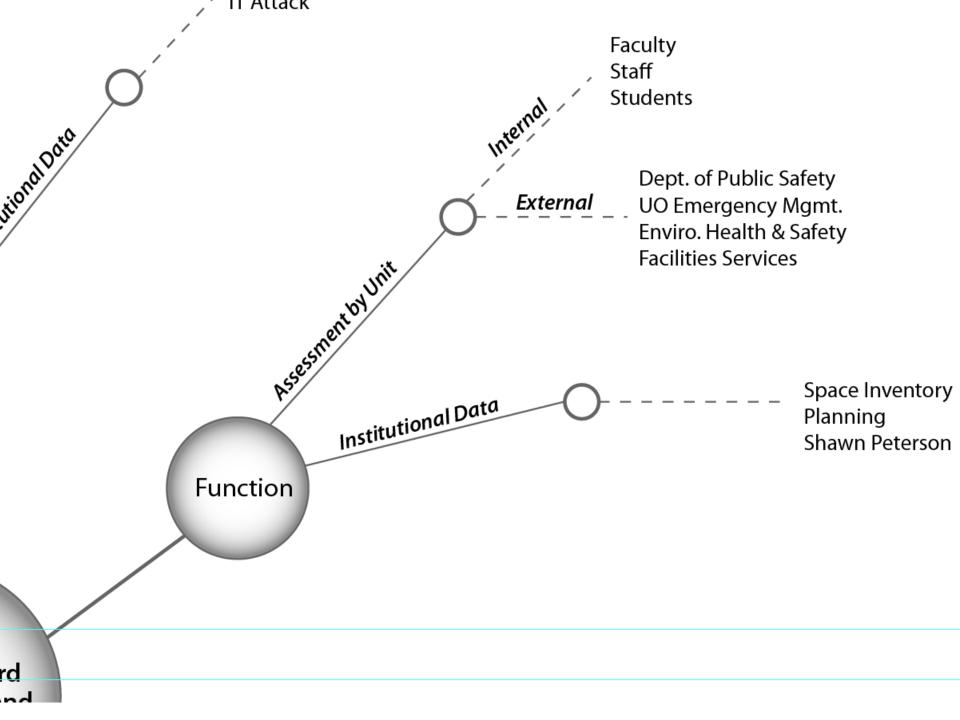


CAMPUS - WIDE



BASIC ARCHITECTURE

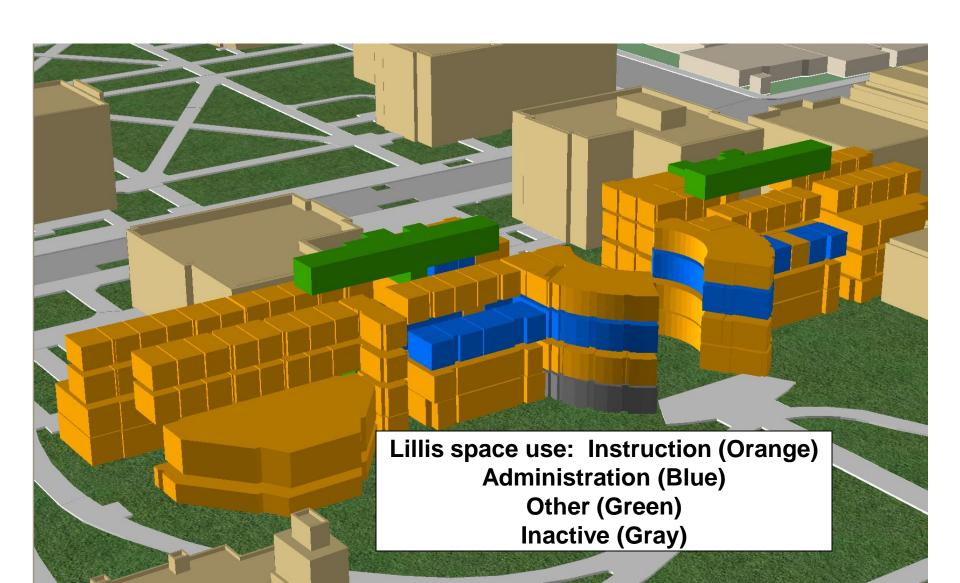


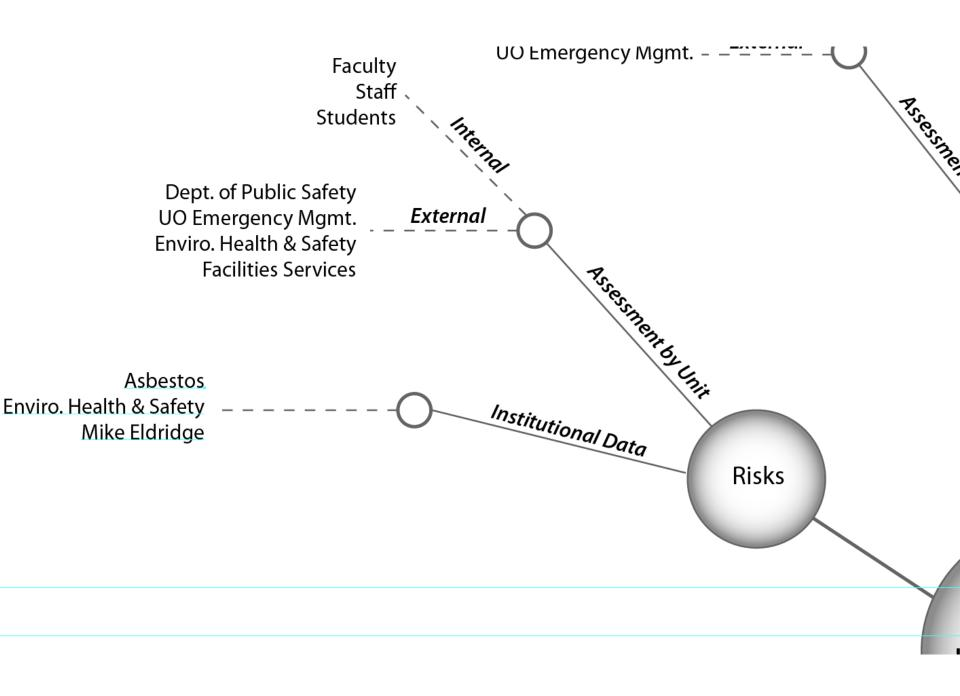


FACILITIES

Shift from Building-Level to Room-Level

Integration of "Space" Database





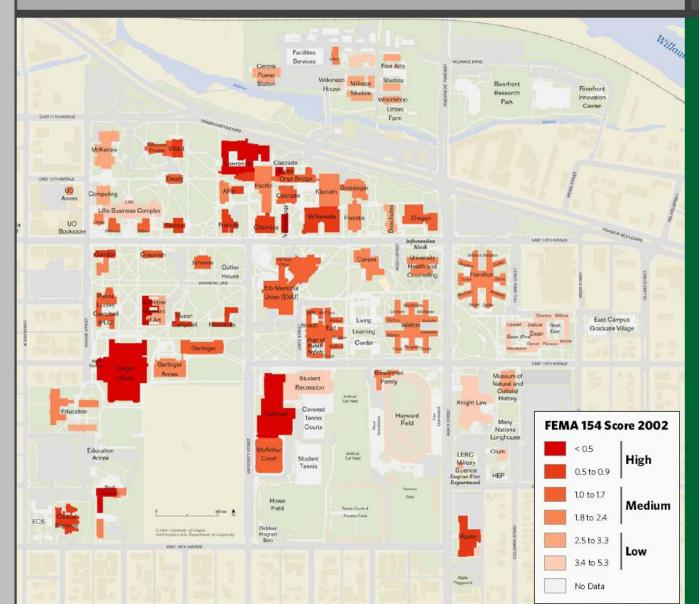
Hazardous Materials

Asbestos Mapping – Database – Friendly Hall



describing the results of its preliminary earthquake Rapid Visual Assessment of UO buildings. The Oregon University System suggests obtaining engineering studies that evaluate seismic deficiencies for those buildings in the "high" or "medium" category shown on the map below.

In September 2005, the Department of Geology and Mineral Industries released a report



EARTHQUAKE

Key Issues

Life Safety

Non-structural elements such as unsecured bookshelves and parapet walls present a threat to life safety in every building.

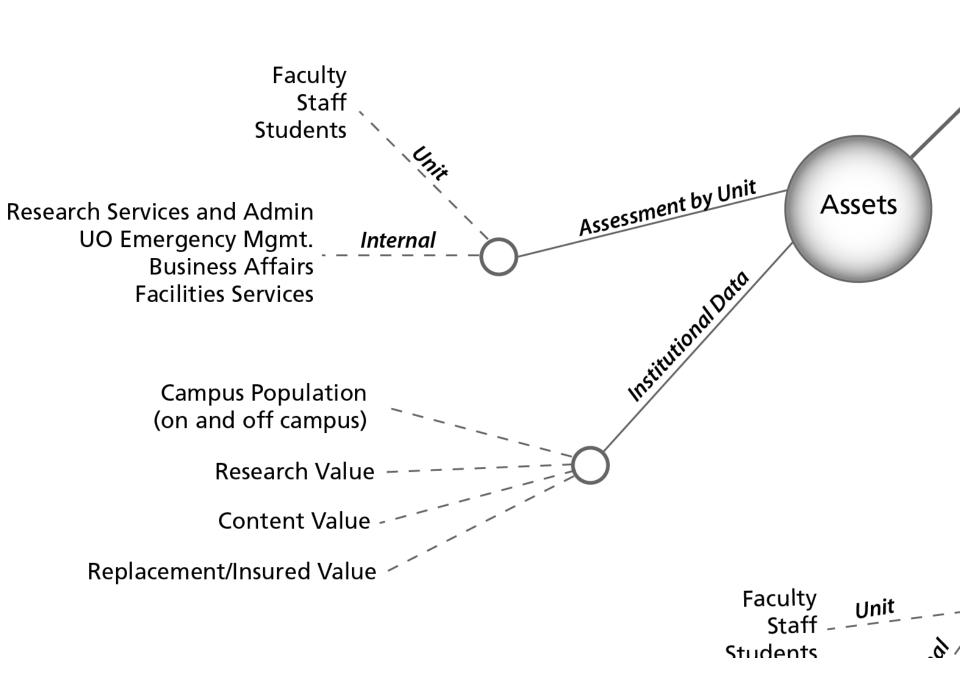
Building Vulnerability

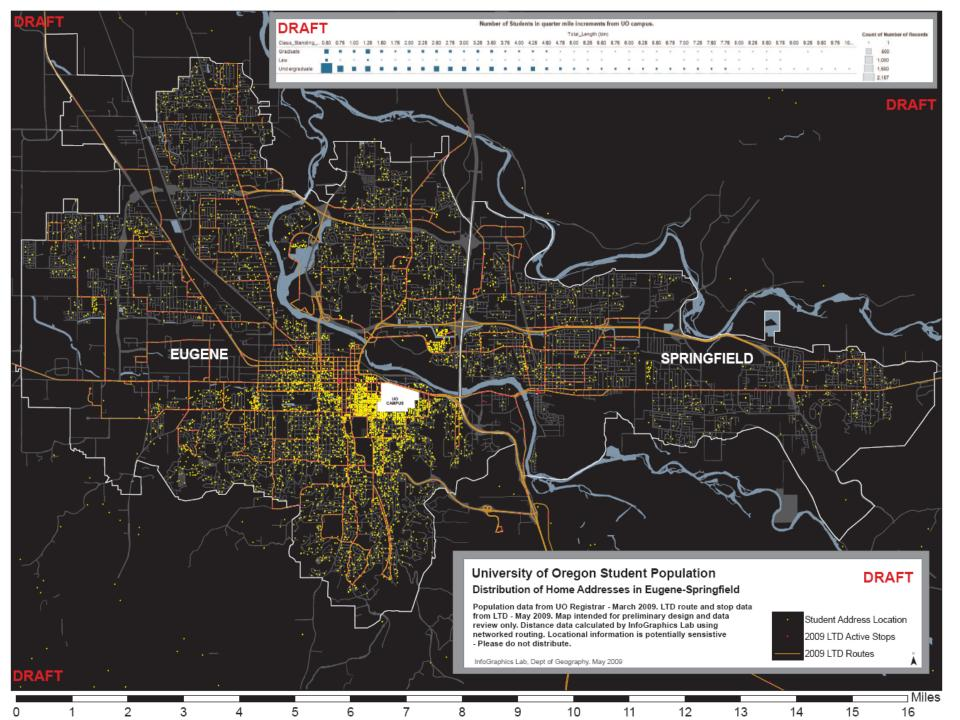
Without an engineering study evaluating the seismic deficiencies, it is difficult to know the seismic vulnerability of a building. The FEMA 154 study identified 47 buildings that could benefit from a seismic study. Other factors, such as historic significance and building occupancy must be considered when determining which buildings should be studied further and potentially retrofitted.

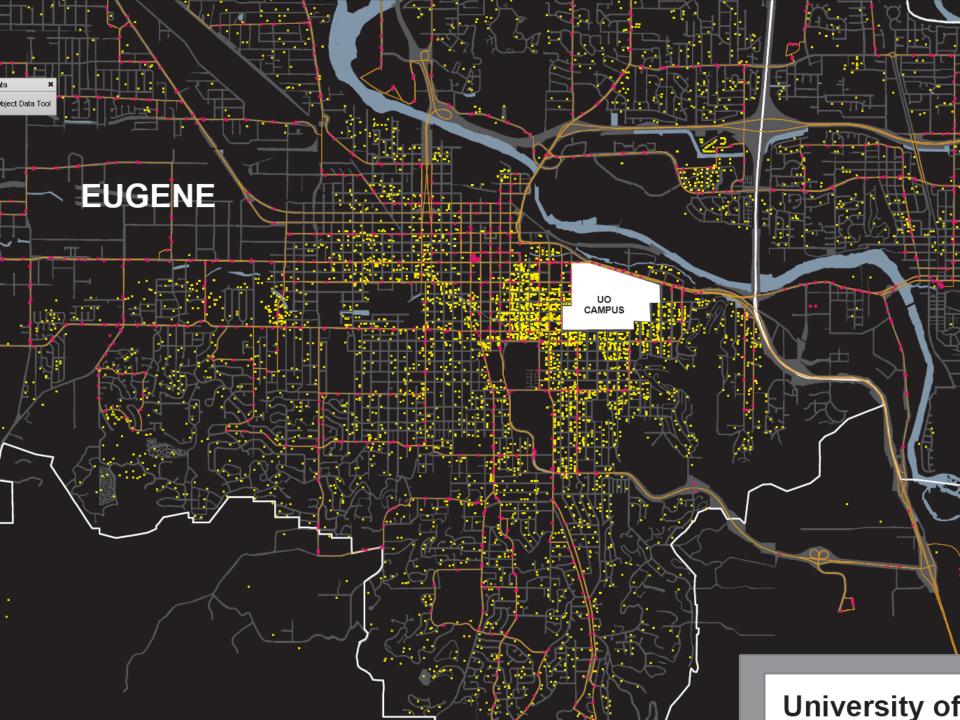
Infrastructure

Many of the buildings that support important infrastructure, such as Prince Lucien Campbell, Oregon Hall, Facilities Services, and Straub Hall Annex have been identified as needing engineering studies to evaluate seismic deficiencies.

See Action Items 1.4, 1.6, 1.7, 3.3 and 5.5





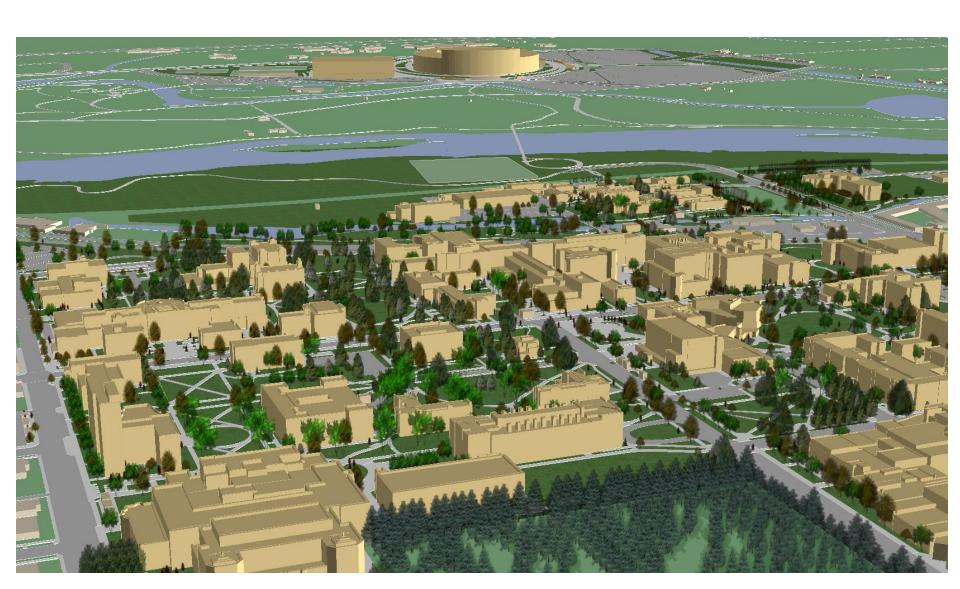




Assets - Economy

What is a Building or Room Worth?

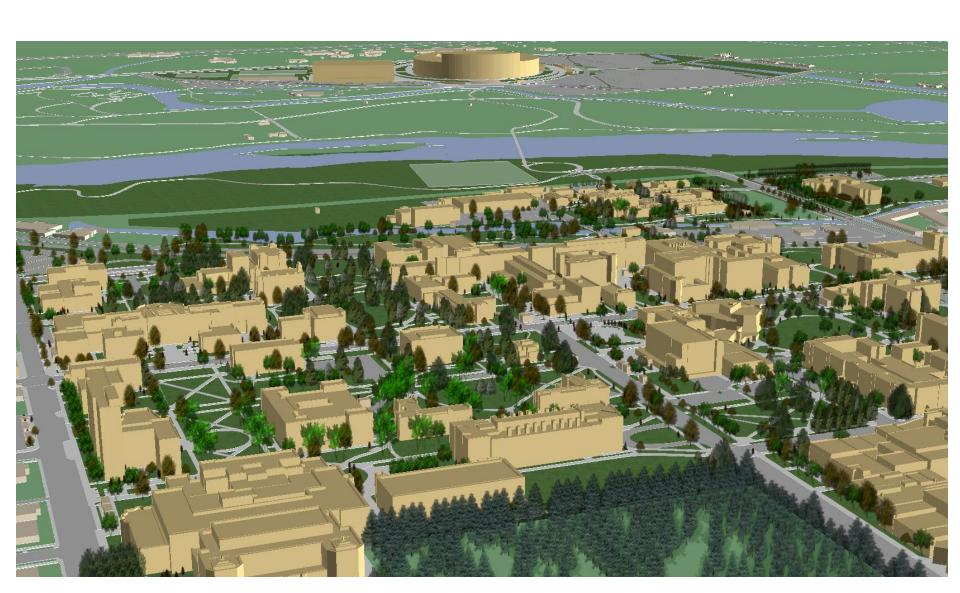
Replacement Value - Insured Value



Assets - Economy

What is a Building or Room Worth?

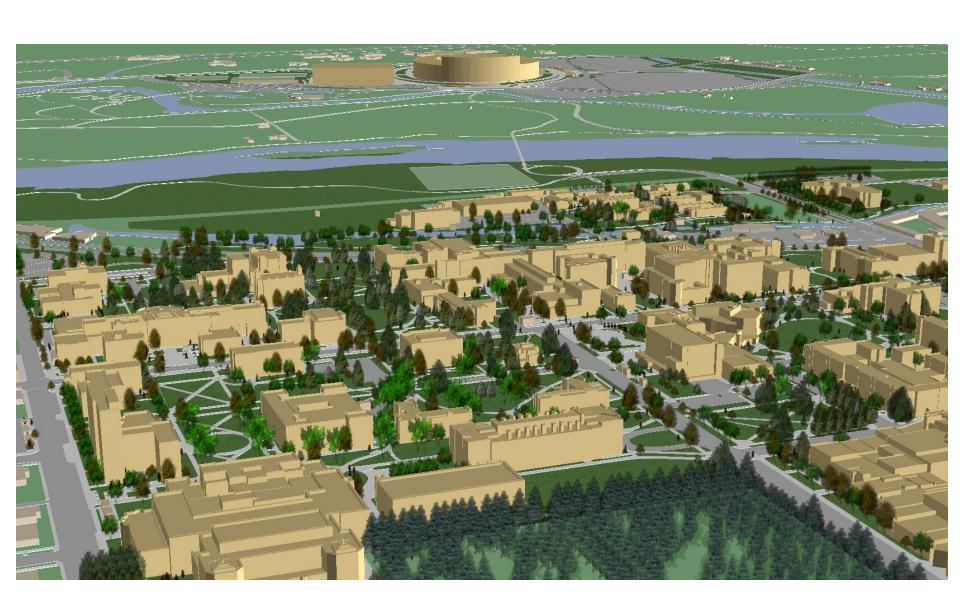
Contents – Valuable Equipment



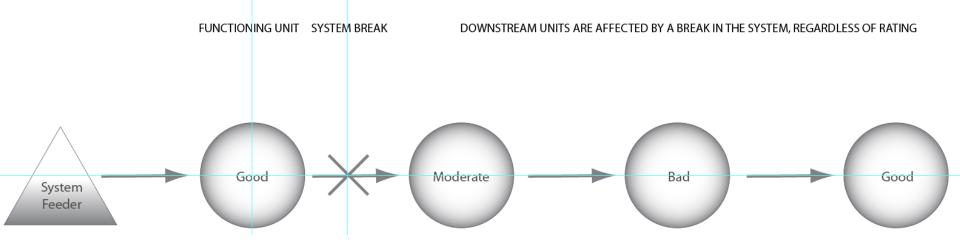
Assets - Economy

What is a Building or Room Worth?

Economic Activity



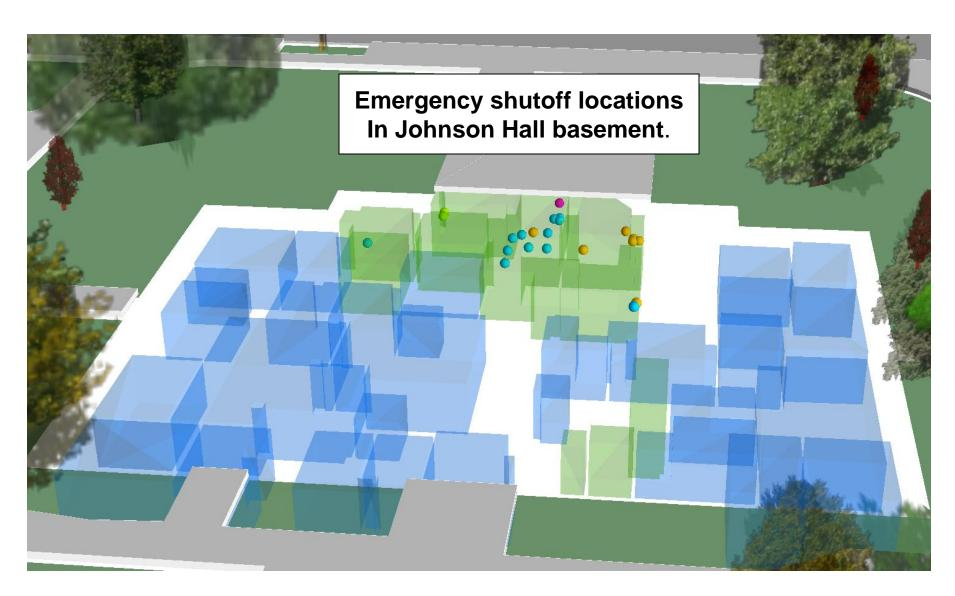
SYSTEM CONNECTIVITY



Assets Critical Infrastructure

Critical Systems for Response

Shut Offs



Critical Infrastructure

Critical Systems for Operations

Tunnel System

